

table of contents

 lake champlain bikeways network map 	1	 woman suffrage way 	12
the adirondack coast	2	coon mountain circuit	13
map legend and climate data	3	 mountain coast connector 	14
 route description 	4	wet and wild	15
water's edge trail	6	• iron to iron	16
rapid descent trail	7	stony lonesome	17
river forks trail	8	fort ticonderoga	18
surrounded by water	9 _	fort to fort	19
rolling reber rambler	10	adirondack marathon trail	20
joe's random scoot	11	safety guidelines	21

Disclaimer: Users assume all risks, inherent and not inherent, in the use of materials recommending routes of the Lake Champlain Bikeways network and all affiliated organizations, and individuals disclaim any and all liability on their part for damages or injuries to persons or property should they occur. Routes are chosen, designated and/or signed because: they are popular, or are preferred, or provide continuous routes to destinations, or are lightly traveled, or are scenic, or have more room for cars and bikes, or possess a combination of these attributes.

Credits: cover - NYDOT, inside cover - Gary Randorf

lake champlain bikeways

Chambly

Jean-sur-Richelieu

Canada

United States

The William H. Miner Story (35. The Climber (38.0)

Over the Hills and Far Away (45.2) The Flatlander (21.1)

Point Au Roche Family Ride (6.1)

Plattsburgh

Monuments, Mills & Music (35.6) Acres of Apples (24.4)

Water's Edge Trail (21.8)

Surrounded by Water (13.7) (Rapid Descent (16.9) (River Forks Trail (11.6)

Rolling Reber Ramble (18.6)

Joe's Random Scoot (38. Woman Suffrage Way (30.

(30.8)

Coon Mountain Circuit (18.5)

Mountain-Coast Connector (28.0) Wet & Wild (36.3)

Fort to Fort (16.9) Fort to Fort (16.9) ny Lonesome (16.5)

Ticonderoga

Adirondack Marathon Trail (26.2)

Pedal Power Panoramas (33.2) Ship to Shore (20.4)
Mountains of Maple (35.0)
Champlain Coast Caper (35.8) International Affairs (26.8) Lake Carmi Dairy Circuit (28.6)

Trail to Two Beaches (17.5)
A Legacy of Ancient Stone (10.1) Liquid Elixir (11.7) Missisquoi Valley Rail Trail (26.4)

St. Albans

Island Life (11.6)

Stone Castles (15.0) Island Line (13.0)

North of the Big Hills (25.7)

Burlington

Mountain Views (38.4) Cycle the City (10.6)

Little Country Hills (19.1)

Covered Bridges (29.1)
Roads Less Traveled (22.2)

Halfway to Heaven (17.9)
Halfway to Heaven (17.9)
Town and Country (31.3)
Mills to Mansions (40.9)
Gap to Gap (62.8)
Moosalamoo Meander (42.3)

America's First Victory (18.8) Rebels' Retreat (42.5) Otter Creek Wandering (33.9)

hitehall

northern adirondack coast bikeways

rondack coast bikew northwest dairyland

champlain islands bikeways heart of vermont bikeways town & country bikeways

network miles 1,636 total

theme loops interpretive

the adirondack coast

Welcome to the Adirondack Coast, a treasured link of the Lake Champlain Bikeways Network. The name refers to a unique transitional zone, a place where two coasts and two cultures meet, where mountains flow into pastures and the waters of Lake Champlain. Rural Champlain Valley roads will transport you back to an era of small farms and villages still defined by their natural settings. The area was not always so peaceful. As you stop to admire breathtaking views or wildlife, keep in mind settlers' efforts to tame the "howling wilderness", the important military battles, and the slashing, burning, forging industries of earlier centuries. These left mountains denuded of trees, air fouled with smoke, and rivers and lakes choked with slag, ash, sawdust, and logs.

Iron forges were the principal industry during the 1800s. Nails, anchors, steamboat parts as well as reduced iron were the products that were loaded on sloops and canal boats bound for Canada or the Hudson River. All of this required huge quantities of wood to produce the charcoal to fire the forges and support ship building and housing.



Penfield Museum, Ironville

map legend



temp & precipitation

average temperature in degrees fahrenheit

	j	f	m	a	m	j	j	a	s	0	n	d
hi	27	30	40	54	67	76	80	78	69	57	45	33
lo	05	07	19	33	44	54	58	56	48	37	28	14


average precipitation in inches

j	f	m	a	m	j	j	a	S	0	n	d
2.4	1.9	2.9	3.1	3.2	3.8	3.9	4.7	4.4	3.5	3.5	2.5

route description

The routes shown in this book are grouped together geographically and as a result by type of ride. The rides in the northern section are primarily on paved roads and suitable for road bicycles. The rides in the area of Essex and Willsboro have longer sections of unpaved roads, which can be avoided easily, that can be ridden on road bicycles with a little patience. The rides that go into the hills west of Port Henry contain long stretches of unpaved roads which would be more comfortably traversed on bicycles with wider tires. These remote areas contain some wonderful scenery and chances to escape from populated areas. Be sure to carry sufficient food and water.

Some of the things to see along the rides are the Adsit log cabin and Blue Stone of Willsboro Point. The stone was used in the foundations of the Brooklyn Bridge and Albany State Capital. In Jay a covered bridge is located near shallow pools that are pleasant places to cool. The state land, "Grove area" in AuSable Forks was lined with historic homes until the flood of 1997 when many were severely damaged.




Crown Point State Historic Site

When traveling west from the lake hills of varying degrees of length and difficulty are encountered. This characteristic increases as one travels to the south. When these rises are climbed one finds many unspoiled valleys and pastures. In the midst of these areas it is difficult to remember the industrial nature of the area in earlier days. There are many historical markers that attest to this history and document the unique industrial and cultural events and locations in the area. The hamlet of Essex is unique in that the entire village, 160 structures built between 1810 and 1860, is designated as a National Historic District. Today all of the towns on the lake provide excellent facilities for both power and sail boating.

A pleasure not to be forgotten when planning ride in this area is that while there are hills everywhere the ends of the rides return to the lake area and are therefore primarily downhill. The lake views provide a good reason to slow down and resist the temptation to get back in a hurry.

The Marathon Trail from Schroon Lake is not close to Lake Champlain but offers a pleasant experience typical of the many inland lakes in the area.

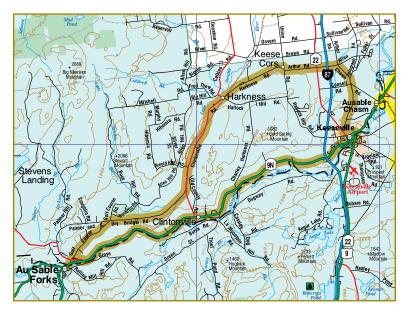


Crown Point Bridge/Ruth Penfield

water's edge trail - 27.3 miles


Intermediate

mile 0.0 R out of Grand Union parking lot in Ausable Forks onto Rt. 9N. 11.3 Enter Keeseville, continue to traffic light. 11.5 At traffic light at four corners, turn L onto Rt. 22 to return to Ausable Forks. R onto Grove St. at top of hill (no sign but across 11.9 from Elementary School - becomes Chasm Rd.) 13.6 Straight on Chasm Rd past apple orchard. 14.0 L at stop intersection onto Arthur Rd. 14.6 Straight through Rt. 22 intersection. 16.2 R at stop intersection onto Union Rd. 16.3 At next intersection, turn L onto Harkness Rd. 18.6 Through intersection onto Clintonville Rd. 22.2 Stay straight onto Dry Bridge Rd. 25.2 Bear Lonto Golf Course Rd. 27.2 Through stop intersection to downtown Ausable Forks. 27.3 Grand Union parking lot. Alternate Route to Port Kent Ferry 11.5 At traffic light at four corners, turn R onto Rt. 22 to downtown Keeseville. 13.5 R onto Rt. 373. 16.7 Port Kent ferry dock to Burlington, VT and Amtrak stop. 600 500 400 300 200 100



rapid descent trail - 17.5 miles


mile	
0.0	Whiteface Mountain Ski Center. Turn L onto Rt. 8
1.0	R on Fox Farm Rd.
1.8	R onto Springfield Rd.
5.4	Turn L onto Rt. 9N.
9.2	Jay Village Green. Turn R onto John Fountain Rd.
	to get to covered bridge. Turn L up Rt. 86 to return to Whiteface Mountain.
14.3	L remaining on Rt. 86 at intersection with
	Whiteface Veterans Memorial Highway, and
	Bonnieview Rd.
17.5	Turn R across Ausable River to return to
	Whiteface Mountain Ski Center.

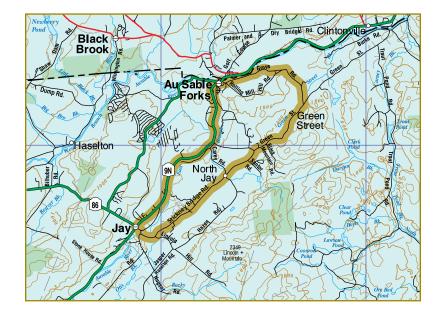




river forks trail - 13.2 miles

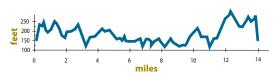
mile	
0.0	R onto John Fountain Rd. at Jay Village Green.
	Park to covered bridge.
0.2	R on Mill Hill Rd.
0.4	L on Stickney Bridge Rd.
2.8	R onto Green St. at intersection of Stickney
	Bridge Rd. and Green St.
5.1	L onto Grove Rd.
8.2	R on Rolling Mill Hill Rd. crossing bridge over
	Ausable River to East Forge St. and downtown
	Ausable Forks.
8.3	L onto Rt. 9N to return to Jay.
8.4	Bear R, remaining on Rt. 9N.
13.2	Jay Village Green.





surrounded by water - 13.7 miles

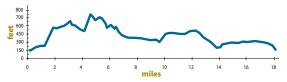
mile	
0.0	Willsboro Village at Boquet River. Head N on Rt. 22
	up steep hill.
0.6	Turn R on Cty 27/Farrell Rd.
0.7	Turn R on Cty 27/Point Rd.
3.0	Willsboro Public Boat Launch.
4.7	Adsit Cabin and historical marker.
5.6	Continue on Sabausin Rd.
6.3	Pavement ends.
6.6	Small parking area and nice short trail to the point.
6.7	Turn L on Corlear Rd.
8.0	Straight on East Bay Rd.
8.3	Pavement starts.
9.7	Road name changes to Frisbee Rd.
10.1	Turn R on County 27/Point Rd.
10.8	Road to State Boat Launch.
11.0	Turn R on Farrell Rd./Rt. 62.
13.1	Turn L on Rt. 22.
13.7	Cross Boquet River into downtown Willsboro.





rolling reber rambler - 17.4 miles

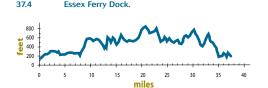
mile	
0.0	Willsboro Village at Boquet River. Head N
	on Rt. 22 up steep hill.
2.9	Turn L on Reber Rd.
3.0	1812 Homestead.
9.2	Intersect County 14 and continue straight at
	County 57/Reber Rd.
9.7	Reber Methodist Church.
11.6	Turn L on County 12/Jersey St.
12.9	Bear L on Sanders Rd.
13.6	Turn R on County 68/Sunset Dr.
14.3	McAuliff Rd.
14.6	Bear L on Sunset Dr. at Coonrod Rd.
16.8	Turn L on County 66/Middle Rd.
16.9	Turn L on Rt. 22 to downtown Willsboro.
17.2	Welcome Center on the left-rest rooms.
17.4	Boquet River.





joe's random scoot - 37.4 miles

mile	
0.0	Head North on Rt. 22 at Essex Ferry Dock.
0.6	L on Catholic Church Rd. (unpaved for 0.4 miles).
2.3	R on County 66/Middle Rd.
5.1	L on County 68/Sunset Dr.
7.4	Bear R on Sunset Dr. at Coonrod Rd.
8.3	L on Sanders Rd.
9.7	Bear R on Jersey St.—sign only for Sanders Rd.
11.3	R on County 57/Reber Rd.
12.7	L on County 14/Deerhead Rdup the hill.
14.3	L on Moss Rd. (unpaved for 1.4 miles)
16.5	Bear L on Moss Rd.
17.5	R on County 12 and cross I-87.
19.5	L on Redman Rd.
20.5	R on County 10/Lewis-Wadhams Rdsign for Redmond I
20.7	L on Ray Woods Rd. (unpaved).
23.2	L on Rt. 9.
23.3	L on Steele Woods Rd. (unpaved).
24.7	Cross paved road.
25.7	R on County 10/Lewis-Wadhams Rd. crossing Interstate.
28.1	L on County 55/Sayre Rd. and continue at 30.2 as road
	bears R until Rt. 22.
	Bear R to Rt. 22.
32.0	Cross Rt. 22 and continue on Cty 55/Wallons Bay Rd.
34.8	L on Cty 9/Lake Shore Rd.
37.4	Essex Ferry Dock.





woman suffrage way - 30.8 miles

intermediate


mile 0.0 Head South at Essex Ferry Dock on County 9/Main St. 0.3 R on School Rd. 0.5 Unpayed for 1.1 miles. 1.7 L on County 66/Middle Rd. 2.9 R on Christian Rd. 3.6 Unpayed for 0.5 mile. R on County 55/Whallons Bay Rd. 5.0 5.3 Cross Rt. 22 and continue on County 55/Sayre Rd. 8.5 R on Power Rd. 9.1 L on Brookfield Rd. 10.4 L on Daniels Rd. 11.6 L on Mason Rd. (unpaved). 12.4 Bear L on Hyde Rd. 14.8 Cross over the Interstate. 15.7 L on County 10/Lewis-Wadhams Rd.-only sign at this intersection is for Hyde Rd. 17.9 Cross over the Interstate. 19.7 L on Alden Rd. 21.2 L on County 55/Sayre Rd. 214 Road bears R and become Walker Rd, at Rt. 22. 25.5 Cross Rt. 22 and continue on County 55/Whallons Bay Rd. 25.8 L on Christian Rd. 25.9 Unpaved for 0.5 miles. 27.9 L on Middle Rd. 29.1 R on School St. 29.2 Unpayed for 1.1 miles. 30.5 L on County 9/Main St. 30.8 Essex Ferry Dock.

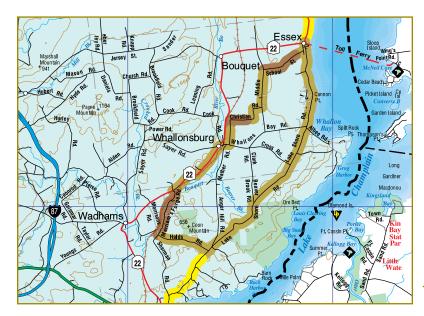




coon mountain circuit - 18.5 miles


mile	
0.0	Head South at Essex Ferry Dock on
	County 9/Main St.
0.3	R on School Rd.
0.5	Unpaved for 1.1 miles.
1.7	L on County 66/Middle Rd.
2.9	R on Christian Rd.
3.6	Unpaved for 0.5 mile.
5.0	R on County 55/Whallons Bay Rd.
5.3	L on Rt. 22.
7.5	L on Merriam Forge Rd. (unpaved).
7.8	Cross Boquet River.
9.0	L on Halds Rd.—there is a steel bridge
	on the right.
9.9	Coon Mountain Trail Head.
10.7	L on County 9/Lakeshore Rd.
12.5	Split Rock Trail Head.
15.9	Straight at Whallons Bay Rd.
18.5	Essex Ferry Dock.





mountain coast connector - 28.0 miles

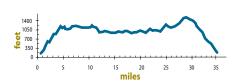
mile	
0.0	Head South on Rt. 22 at the library Lawn in Westport.
	•
1.0	L on Camp Dudley Rd.
3.5	L on Rt. 9N/Rt. 22
3.6	R on Napper Rd.
4.5	R on Stevenson Rd.
5.6	L on Mountain Spring Rd. (unpaved).
6.7	R on Macmahon Rd. (no sign).
9.1	L on Ledgehill Rdturns into Megsville Rd.
11.2	Pavement ends for 0.7 miles.
12.9	L on Rt. 9N.
15.3	Entering Elizabethtown.
15.7	R on Rt. 9.
15.9	R on Rt. 9/Court St.
16.1	R on County 8/Maple St.
20.7	Cross over the Interstate.
23.0	R on Rt. 22.
24.1	R on Sam Spear Rd.
26.0	L on Rt. 9N/Main St.
28.0	Library Lawn in Westport.
20.0	Library Lawii iii Westport.





wet and wild - 36.3 miles

mile	
0.0	Iron Center in Port Henry–Parking.
	Head North on County 4/Rt. 22/9N.
0.5	L up hill onto Broad St.
1.8	Continue straight up hill on County 42/Tarbell Hill Ro
2.9	Continue straight through intersection at Moriah
	Corners on County 42/West Moriah Rd. which
	becomes Windy Hill Rd.
5.9	Bear L onto Rt. 4/Ensign Pond Rd.
15.4	Keep R to Rt. 9.
15.5	R on Rt. 9
19.8	Sharp Bridge State Campsite on R.
22.4	Before I-87, R on County 6/Tracy Rd.
30.2	R at 4 way stop on Witherbee Rd.
30.4	Bear L down hill on Witherbee Rd.
32.7	Moriah Center-L on Rt. 4/Dugway Rd.
34.4	L at intersection on Rt. 4.
35.7	At bottom of hill R onto Rt. 22/9N.
36.3	L to Iron Center.





iron to iron - 26.1 miles

advanced-hills and unpaved stretches

aarancea	mile and ampared successes
mile	
0.0	Iron Center in Port Henry–proceed past RR.
	station onto Park Pl. Head South on Rt. 22/9N.
0.5	R on Whitney St and go under RR bridge 0.4
	miles later.
1.0	L on Lakeview Rd. (no sign) after bridge.
1.1	Pass under second RR bridge.
1.6	R up hill on Henry's Mill Rd.–becomes Edgemont
	Rd. later. Only sign is for Lakeview Rd.
3.1	L on Moriah Rd. (Cty 7).
3.8	R on Breed Hill Rd. (unpaved).
7.8	Bear L at Narrow Town Rd.
7.9	R on Hogan Hill Rd. (sign faces south).
10.2	R at "T" on Hog Back Rd. (up hill)—Sign designates
	Hogan Hill Rd.
11.4	L on Penfield Rd.—sign designates Hog Back Rd.
12.7	L on Creek Rd. at Penfield Museum.
14.1	Bear L on Creek Rd.
17.0	L on County 7/White Church Rd. going up hill-
	Church on right at intersection after turn.
23.3	R on Henry's Mill Rd.
25.4	L on Rt. 22/9N.
26.0	R into Train Station on Park Pl
26.1	Iron Center.
L	
1300	Mak M
900	
y con 1	

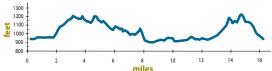




stony lonesome - 16.8 miles

Intermediate-unpaved stretches. Mountain or cross bicycle recommended

mile	
0.0	Penfield Museum in Ironville-parking.
	Head south on County 2/Corduroy Rd.
1.5	R on Stony Lonesome Rd. which becomes
	Fleming Pd Rdunpaved.
4.2	Bus turnaround.
4.5	Beaver dam on the left if you look back.
8.1	R on Letsonville Rd. (no sign). There is a sign
	for Fleming Pd Rd.
13.8	Bear R on Old Furnace Rd.
15.3	Pavement starts.
16.6	Bear L on Corduroy Rd.
16.8	Penfield Museum in Ironville.
1300 ↓	
1300	· · · · · · · · · · · · · · · · · · ·






fort ticonderoga

As the major transportation route of the 1700s the control of Lake Champlain was vital to the military campaigns of the time. The Crown Point Historic Site and Fort Ticonderoga were two of the most strategic locations on the lake. The Crown Point Historic Site contains ruins of both French and English fortifications with ample walking paths and interpretive signage to provide the visitor with a good understanding of the events that took place there. There is also a museum, small fee, with many artifacts and a short movie. This location is also the site of the Champlain Bridge, rebuilt in 2011, that has bike lanes and sidewalks to provide access to the Chimney Point Museum on the Vermont side.

Fort Ticonderoga is a major reconstruction that also serves as a museum with many exhibits on military history. At the same place, but for a change of pace, a visit through the King' Garden is a pleasant experience. The Ticonderoga Ferry which can be found at the end of Rt. 74 has a unique history and operation of its own. To obtain a real overview of the area, particularly from a military point of view, a visit to the top of Mt. Defiance from the end of Defiance St. in the Town of Ticonderoga is a very rewarding experience.




Fort Ticonderoga, Ticonderoga

fort to fort - 16.9 miles

Intermediate

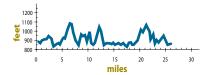
mile 0.0 Lake Champlain Visitors Center-parking. Head South on Rt. 903. 0.0 2.8 L on Trimble Rd. 3.9 Cross RR and bear L on Lake Rd. 6.1 L on Rt. 22/9N. 6.7 Crown Point. 10.8 L on County 43/Shore Airport Rd. 14.9 L on Rt. 22. 15.4 L on Rt. 74. 15.9 Enter Gate on R to Fort Ticonderoga. 16.9 Fort Ticonderoga.





adirondack marathon trail - 26.2 miles

mile	
0.0	Start in downtown Schroon Lake. Parking at City
	Hall on Leland Ave. Head north on Rt. 9.
1.9	R on Alder Meadow Rd.
4.2	R on Adirondack Rd.—was called East Shore Rd.
11.2	Adirondack Rd. becomes Redwing Rd.
12.5	R continuing on East Shore Dr. (Warren Cty 15) at general store—parking.
47.0	
17.0	R on E Schroon River Rd. (Warren Cty 62)
17.8	R on Rt. 9.
26.1	R on Leland Ave.
26.2	End of Marathon Trail in Schroon Lake.






safety guidelines

Motorists and bicyclists share scenic roads. Use caution on narrow, winding or unpaved roadway. Follow traffic laws and ride safely. Bicycles are vehicles by law and have the right to use public roads. You are responsible for operating your bicycle under all conditions.

when cycling, please follow these guidelines:

Source: Mad about Cycling

- 1. WEAR A HELMET and cycling gloves.
- 2. Ride with the flow of traffic.
- 3. When using travel lanes, follow motor vehicle laws. Obey all traffic signs and signals. Do not cut corners.
- 4. Use clear hand signals when making turns or stopping.
- 5. Ride in a straight line at least 3 feet from parked cars or curbs.
- 6. If you must ride at night, use lights and reflectors.
- 7. Ride defensively! Be aware of motorists' actions.
- 8. Be aware of train tracks and other road conditions.
- 9. Ride single file.
- 10. Carry items in panniers or a handle-bar pack.



Cyclists touring the Champlain Bikeway/Gary Randorf

general information

lake champlain bikeways mission

To promote bicycling throughout the Lake Champlain regions of New York, Vermont and Québec for the purposes of increasing opportunities for bicycle recreation and transportation, improving the quality of life, enhancing the economic vitality, advocating for sustainable communities, encouraging healthy lifestyles and raising public awareness and appreciation of inherent scenic, historic, cultural, natural, and recreational resources throughout the area.

lake champlain bikeways clearinghouse

Contact us to order a variety of LCB publications, as well as other regional bicycling information:

Lake Champlain Bikeways, c/o Local Motion Trailside Center One Steele Street #103

Burlington, VT 05401

802.652.BIKE (2453)

info@champlainbikeways.org, www.champlainbikeways.org

Disclaimer: Users assume all risks, inherent and not inherent, in the use of materials recommending routes of the Lake Champlain Bikeways network and all affiliated organizations, and individuals disclaim any and all liability on their part for damages or injuries to persons or property should they occur. Routes are chosen, designated and/ or signed because: they are popular, or are preferred, or provide continuous routes to destinations, or are lightly traveled, or are scenic, or have more room for cars and bikes, or possess a combination of these attributes.

acknowledgements

This version of Adirondack Coast Bikeways was developed through a partnership among Lake Champlain Bikeways, the Lake Champlain Basin Program, and the Lake Placid CVB/Regional Office of Sustainable Tourism. The original version was a grassroots effort of cyclists, businesses, Cornell Cooperative Extension, Adirondack Council, Fort Ticonderoga, Boquet River Assoc., Moriah Economic Development Zone and Pride of Ticonderoga in cooperation with Lake Champlain Bikeways. We would like to acknowledge funding from the Federal Highway Administration's National Scenic Byway Program, through the All-American Road, Lakes to Locks Passage, for the design template for this guidebook. The partners of this brochure support the efforts of Lake Champlain Bikeways. We are proud to be included in its 1,636 mile network.

emergency info

To reach Police, Fire & Rescue dial 911. If using a cell phone, please be aware of your location.





